



Preliminary Environmental Information Report [PEIR]



# Hirwaun Power Project Volume 3 - Figures Hirwaun Power Limited

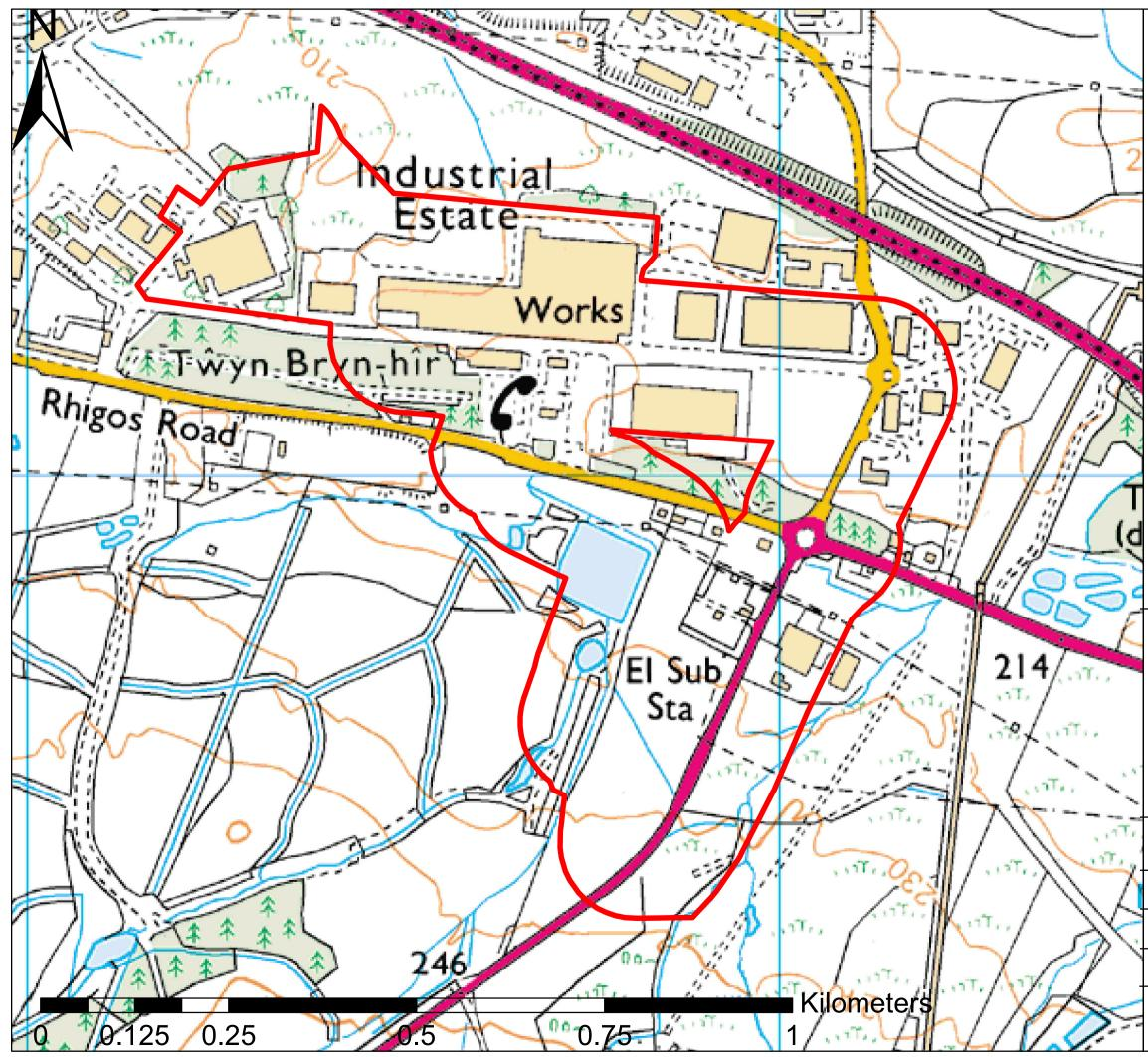
### Contents

	Figure Number	Name
1.1	Project Site Location	
4.1	Power Generation Plant Indicative	e Illustration
4.2	Project Site Incorporating Connec	tion Options
6.1	Study Area showing Sensitive Eco	ological Receptors
7.1	Location of Noise NSRs and Preli	minary Noise Contours
9.1	Location of Watercourses in the v	icinity of the Project Site
11.1	Study Area for LVIA	
11.2	Landscape Context	
11.3	Landscape Character	
11.4	Location of Proposed Preliminary	Viewpoints
11.5-11.11	Preliminary Photomontages	
14.1	Location of Archaeological Sites in	n the 1km Study Area

-



# Hirwaun Power Project Preliminary Environmental Information Report [PEIR] Volume 3 - Figures



Project Site						
DOCUMENT REF:	SITE DESIGN VERSION:	DATE:				
PB	v1	07/10/2013				
BAR SCALE	0 0.04 0.08 0.	12 0.16				
<b>1:5,000</b> @ A3		Km				
DRAWN BY:	CHECKED BY:	APPROVED BY:				
AG	CL	CL				
PARSONS BRINCKEF		gure 1.1				



Reproduced from Ordnance Survey digital map data. © Crown Copyright 2012 All rights reserved. Licence number 01000031673.



Rhigos Substation (by national grid) ---

221 341

11111

North

Demineralised Water Trailer Area | | 5 x Gas Turbine Generators, max 35m high and 10m diameter stac

**Banking Compound** 

Attenuation Pond

**Gate House** 

Control Room / Office / Workshop

**Black Start Generator** 

3000m3 Raw / Fire Water Tank

6000m3 Water Tank

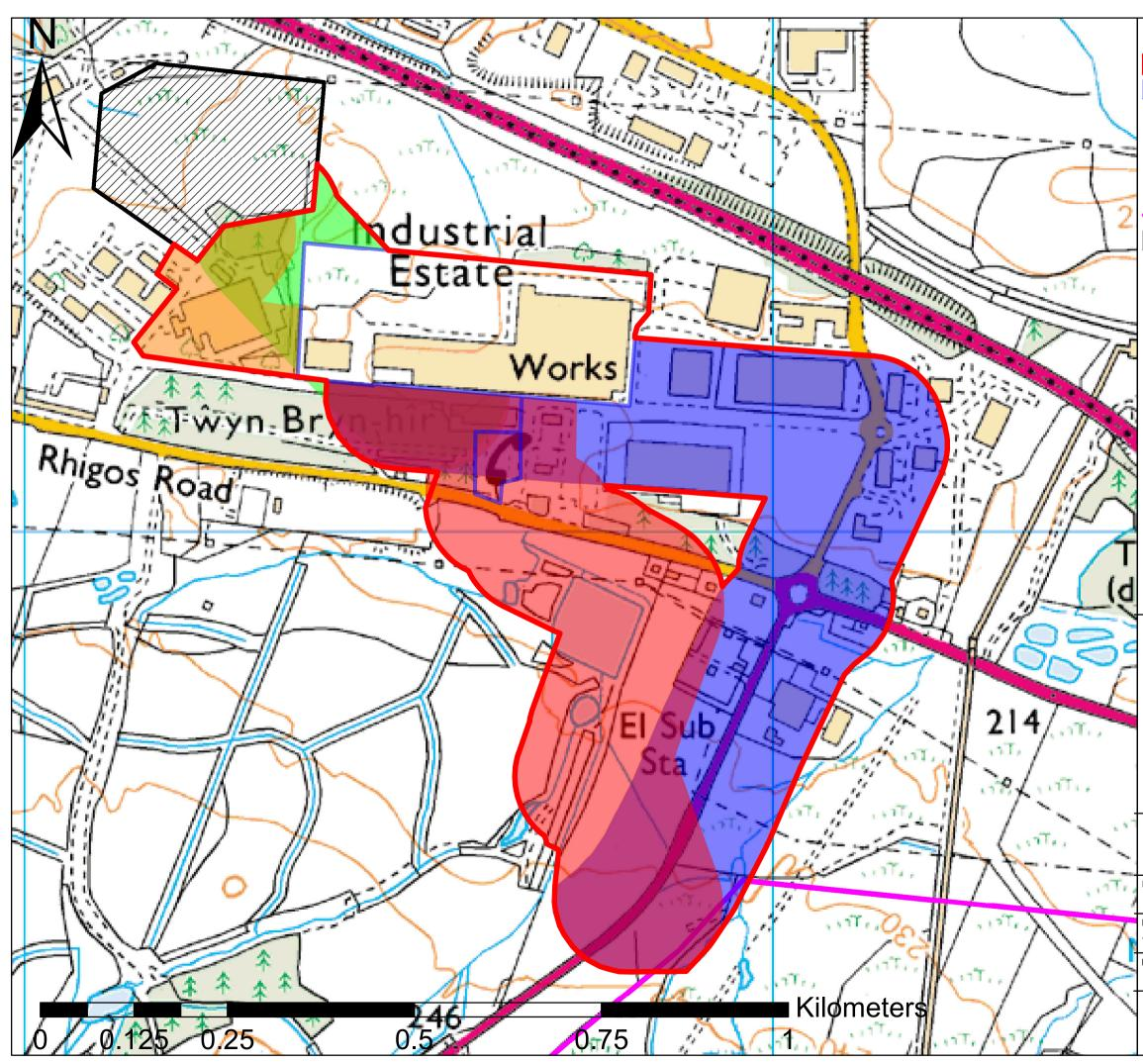
1-ant

**Gas Receiving Station** 

Main Avenue

Hirwaun Power Limited | Figure 4.1 | Axonometric | Tagged | Size A3





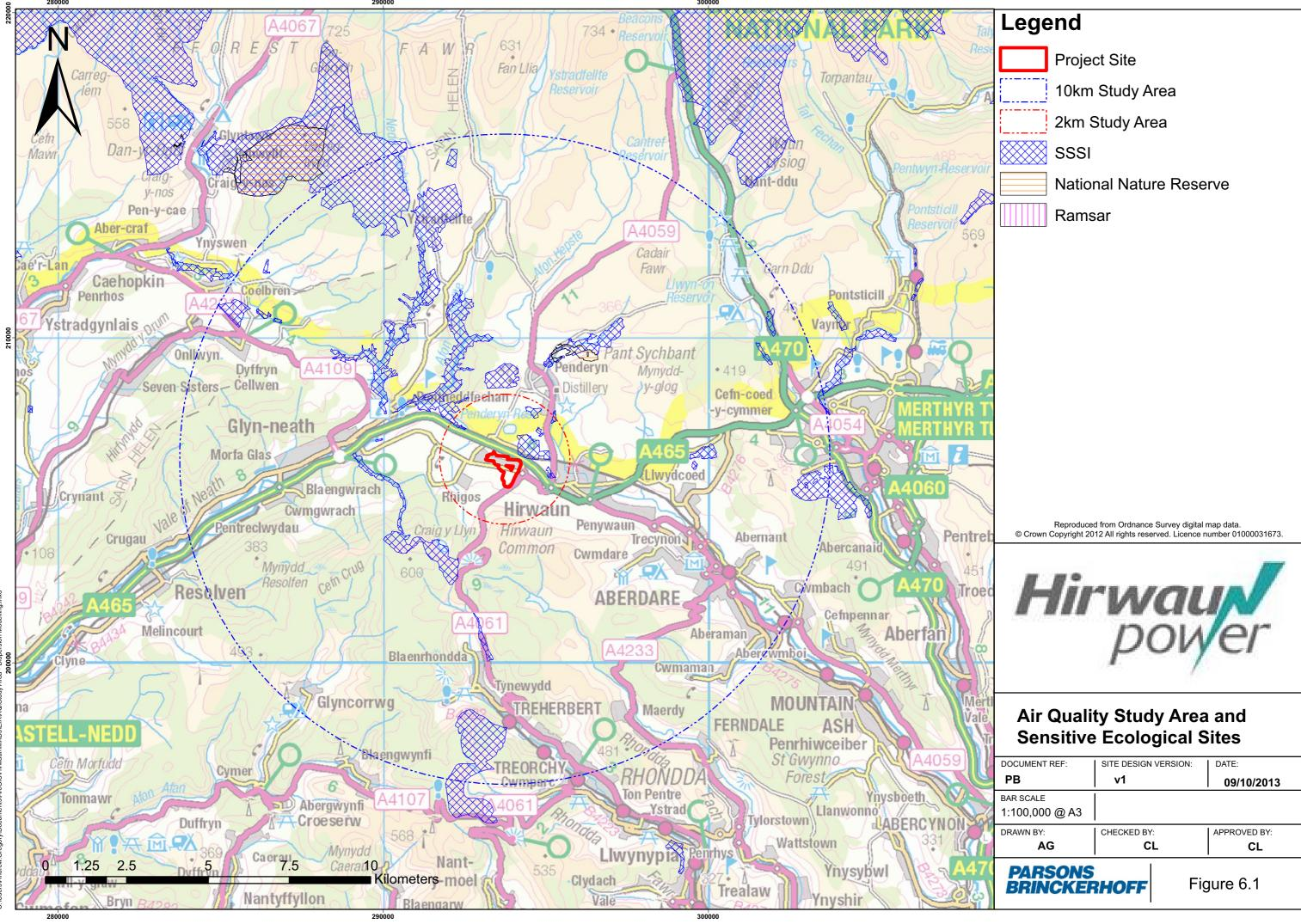
Lege	end
	Project Red Line Boundary
	Power Generation Plant proposed boundary
	Gas Connection Route Option 1
	Gas Connection Route Option 2
	Electrical Connection Route Option 1 (Underground)
	Electrical Connection Route Option 2 (Overhead)
	Gas Distribution Network
[]]]	Rhigos Substation (by National Grid)


Reproduced from Ordnance Survey digital map data. © Crown Copyright 2012 All rights reserved. Licence number 01000031673.



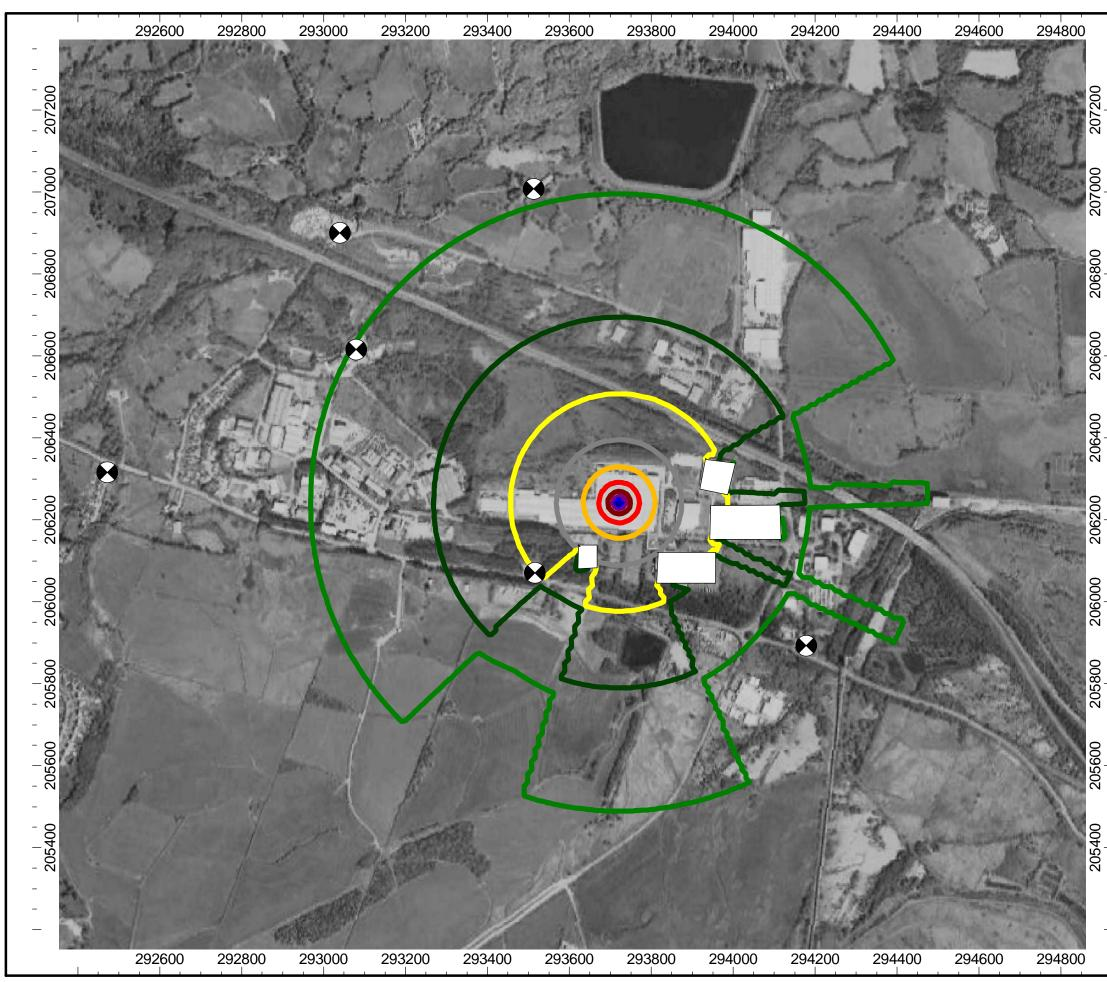
## **Project Site Incorporating Connection Options**

DOCUMENT RE	F:	SITE DESIGN VERSION:		DATE:
PB		v1		07/10/2013
BAR SCALE		0 0.04	0.08 0.4	12 0.16
1:5,000	@ A3			Km
DRAWN BY:		CHECKED BY:		APPROVED BY:
AG		CL		CL
PARSO BRINC			Fig	jure 4.2

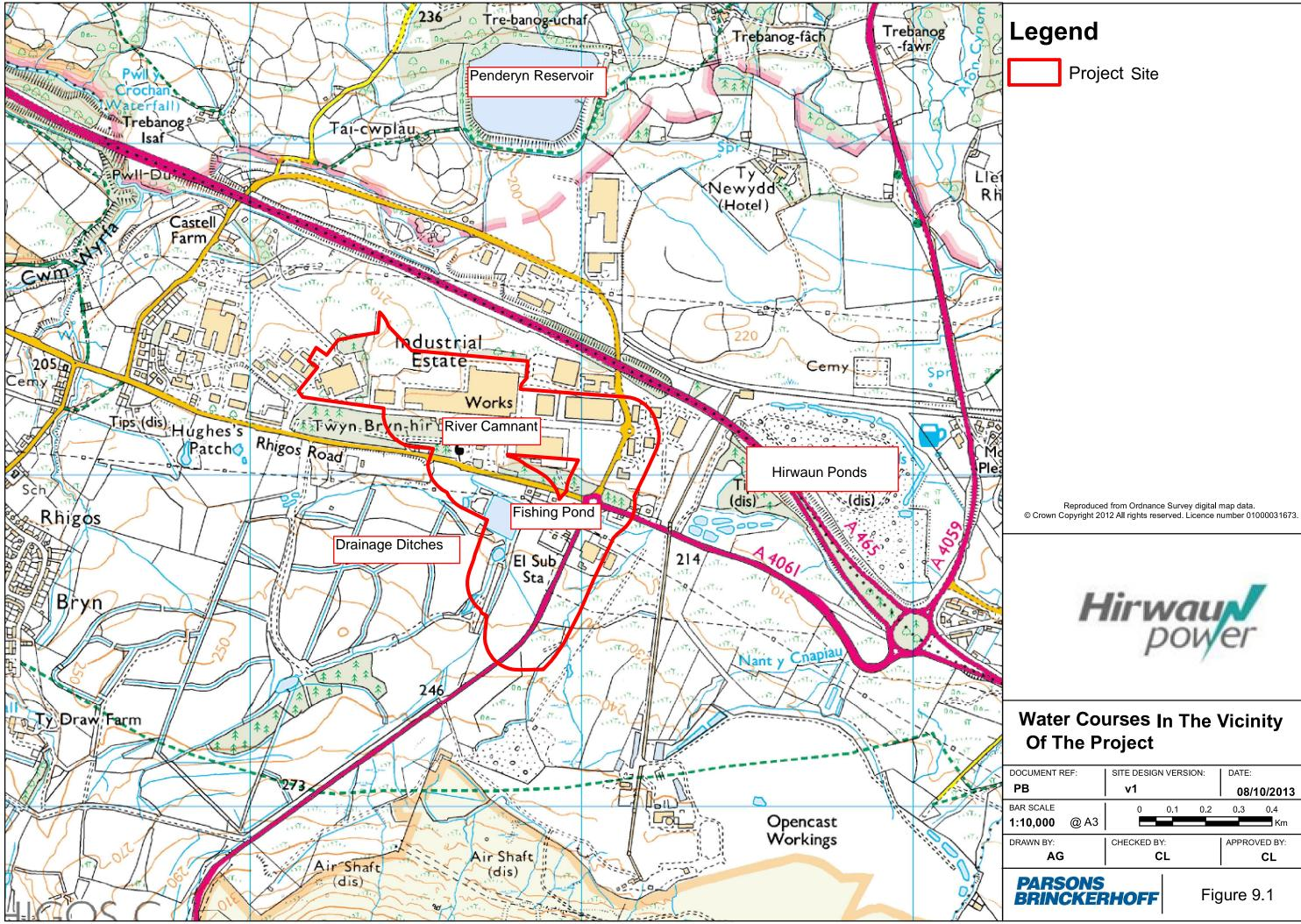




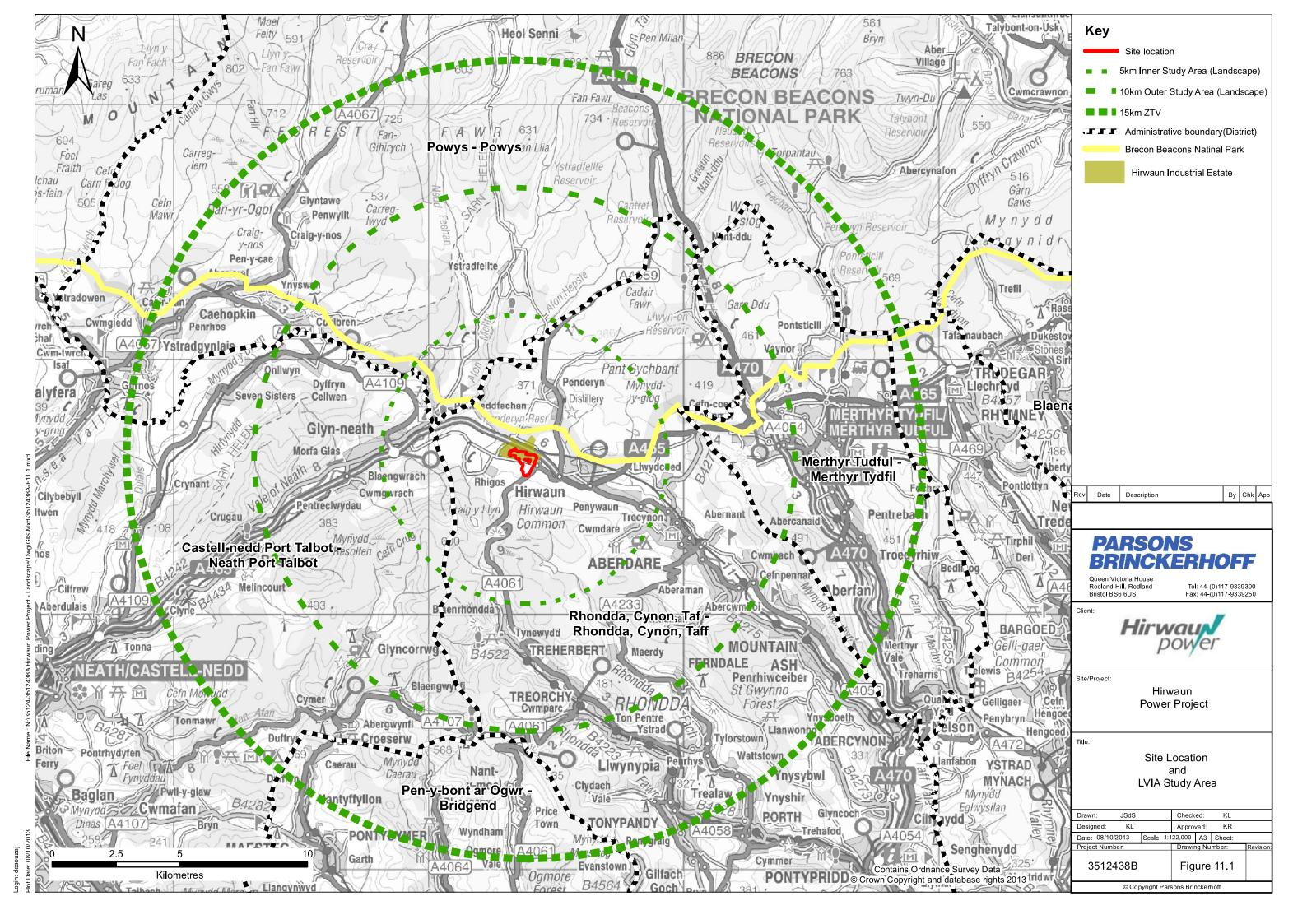
DOCUMENT REF:	SITE DESIGN VERSION:	DATE:
PB	v1	09/10/2013
BAR SCALE		
1:100,000 @ A3		
DRAWN BY:	CHECKED BY:	APPROVED BY:
AG	CL	CL
PARSONS BRINCKER		gure 6.1

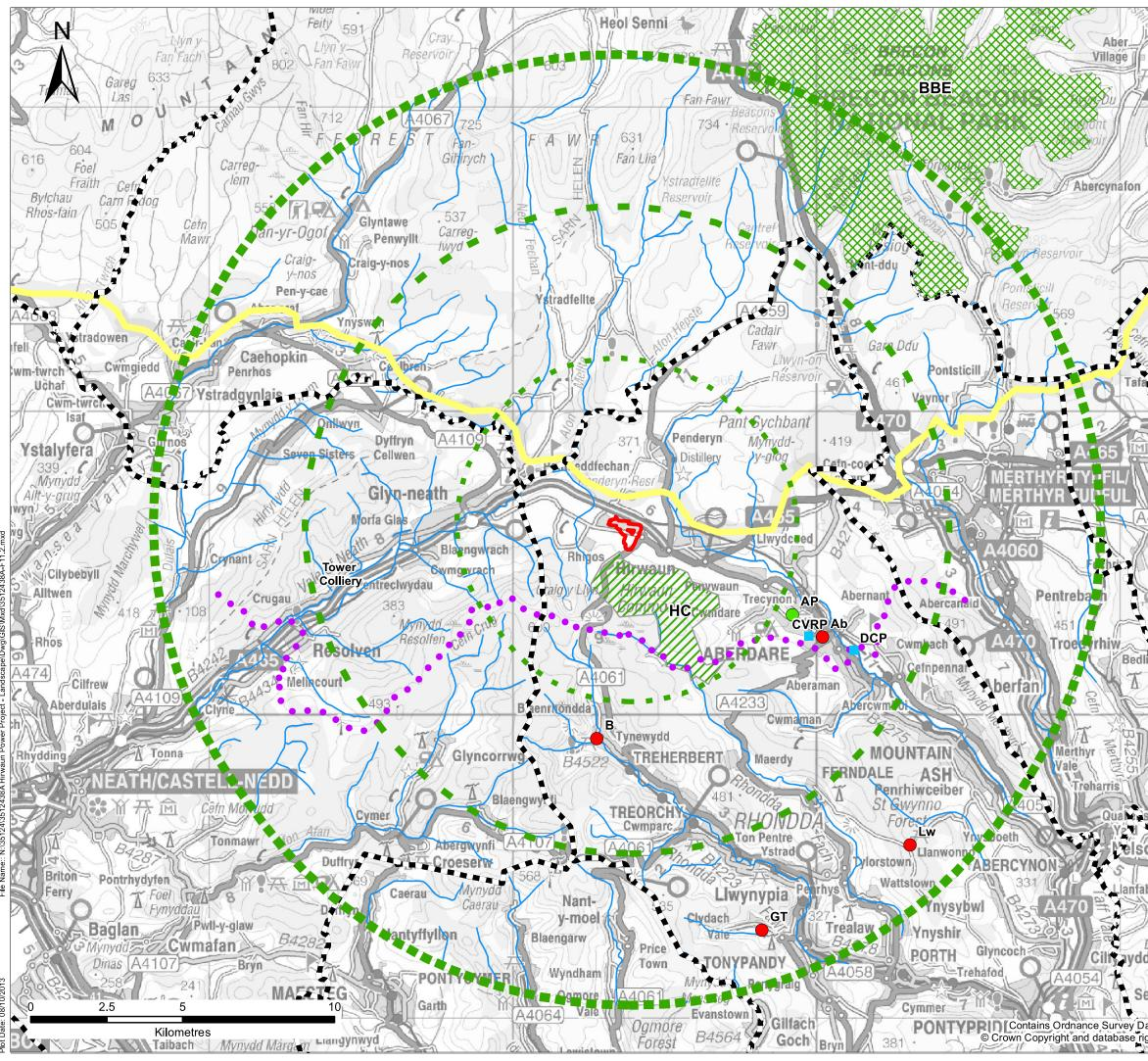


Scale 1 : 12699						
Hirwaun	Ρο	wer	Project			
Preliminary I	Preliminary Noise Contour Plot					
Hir	Hirwau					
Figure 7. 1						
Drafted Checked		08/13 08/13	PTB FO			
	50/	50/15				
PARSONS BRINCKERHOFF sound exposure level in dB(A)						
receiver point height: 4 m above ground grid distance: 10 m						
Residential Receptor						
	> 35. > 40.	0 dB dI 0 dB dI 0 dB dI 0 dB dI	B(A) B(A)			
= 50.0  dB  dB(A) $ = 55.0  dB  dB(A) $ $ = 60.0  dB  dB(A) $ $ = 65.0  dB  dB(A)$						
	> 70. > 75. > 80.	0 dB dE 0 dB dE 0 dB dE 0 dB dE	B(A) B(A) B(A)			
sheet No.			total sheets			

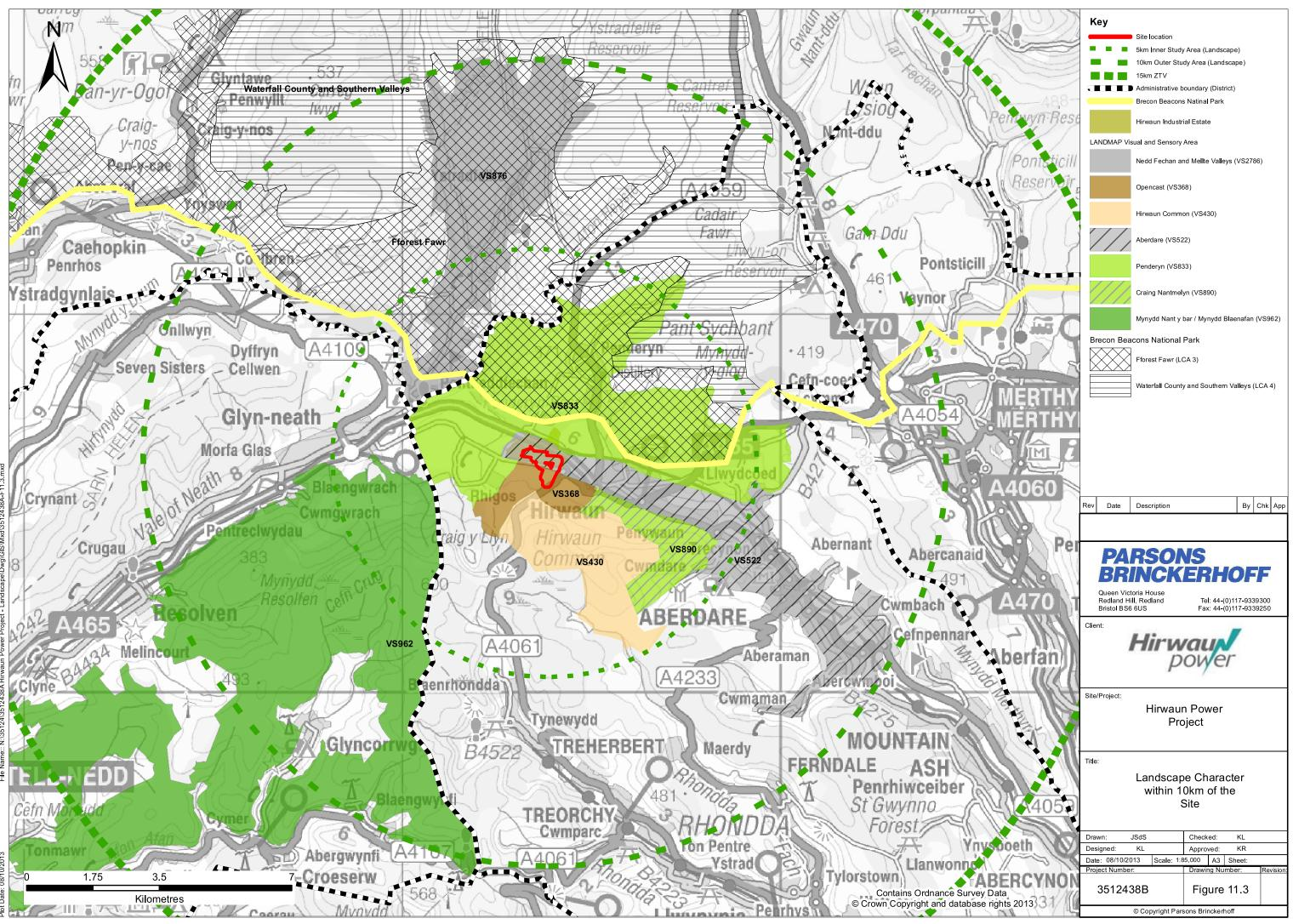


DOCUMENT F	REF:	SITE DESIGN VERSION:		DATE:		
РВ		v1		08/	10/2013	
BAR SCALE		0	0.1	0.2	0.3	0.4
1:10,000	@ A3					Km
DRAWN BY:		CHECKED	BY:		APPRO	VED BY:
AG	i		CL			CL
<b>PARS</b> BRIN				Fig	gure (	9.1

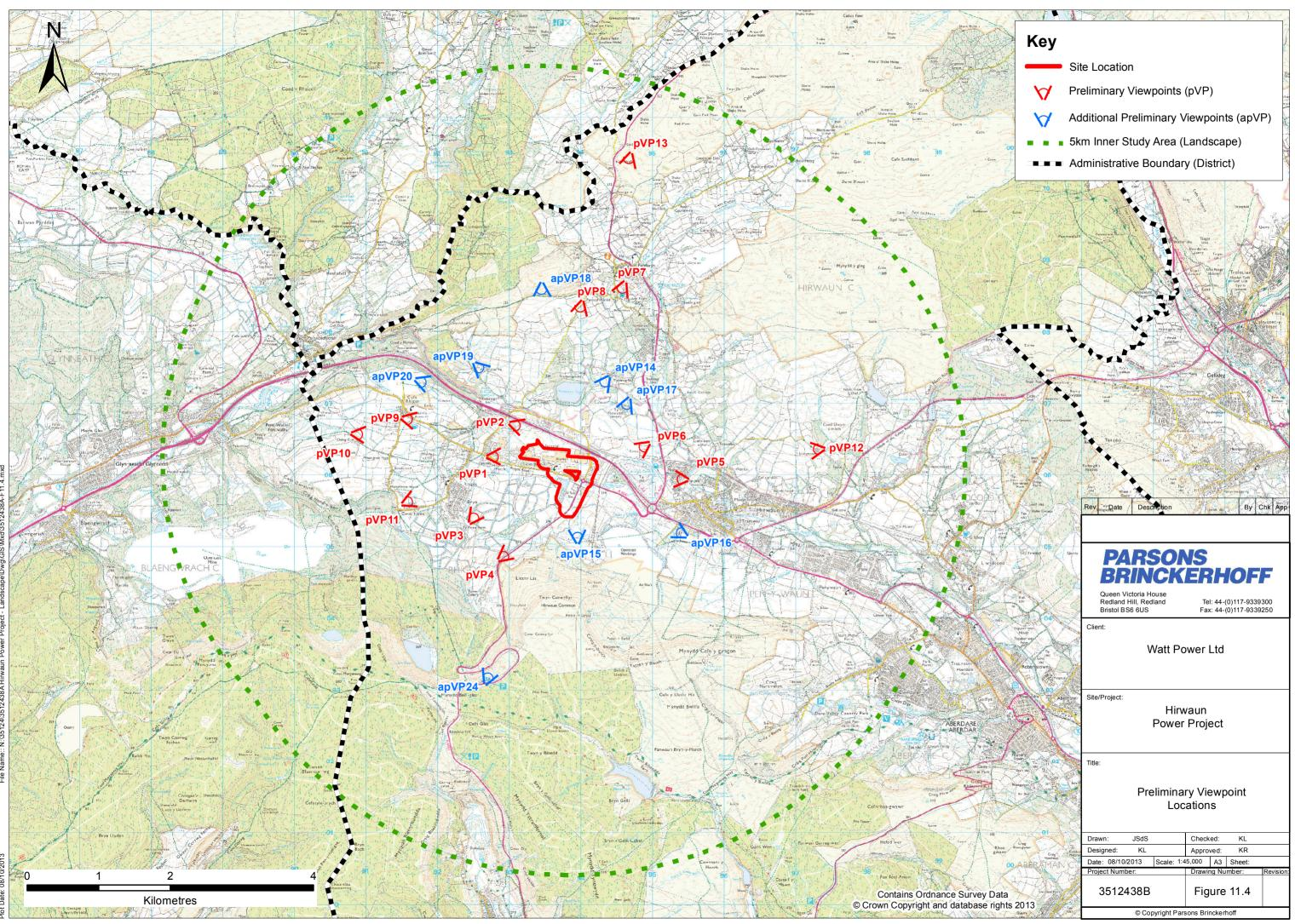




Talybont-on-	Key				
		Site location			
			dy Area (Lands	cape)	
FÅ BIN C			tudy Area (Land		)
Cwmcra		15km ZTV			
· Camal	(II)	Administrative	boundary (Dis	trict)	
550		Brecon Beaco	ns National Pa	rk	
non		Conservatio	nAreas		
Dyfinyn 516 Gârn	Code		Name		
HPM 516	Ab	Aberdare Tov	wn Centre		
ON Garn	B	Blaenrhondd			
Caws	GT Lw	Glan-Y-Llyn, Llanwonno			
Mynyd	Special	Landscape A	r02		
la agavni					
		Hirwaun Com	mon		
		Brecon Beaco	ons		
Trefil	F	Registered Histo	oric Parks and (	Garden	IS
5 Star	Code	Name			
33 1456	AP	Aberdare Pa	rk		
naubach		Country Pa	arks		
CALL SI CALLS	Code		Name		
TRUDECAR	DCP CVRP		ley Country Pa alley River Pa		
Liechrivd		-		I.N.	
B4.57	•••		jannwg Way		
RHYMNEY		- River			
EL TIZAS					
4692.0					
447					
Pontlotty					
A A A	Rev Date	Description		By C	hk App
Tirphil		BOOL			
A Deri	PA	RSON	15		_
i og	BR	INCK	ERHC	DF	F
A Star A		ctoria House Hill, Redland	Tel: 44-(0)1 <sup>,</sup>	17-9339	300
and the	Bristol BS		Fax: 44-(0)1		
	Client:				
BARGO		Hirv	Vau		
Gelli-gae		1	ower		
Telewis		P			
BAZOY	Site/Project:				
Gelligaer			n Power		
Penybryn		Pro	oject		
on Her					
2 A472	Title:				
bon YSTRAD		1	nn () - : : :		
MYNACH		Landsca	pe Contex	τ	
Mynýdd					
Eglwysilan					
	Drawn:	JSdS		KL	
N. P	Designed: Date: 08/10/2	KL 2013 Scale: 1:1	110 1 1	KR eet:	
enghenydd	Project Number		Drawing Numbe		Revision:
ata Abertrid	35124	38B	Figure 1 <sup>2</sup>	1.2	
ghts 2013		@ Conveictor	-		
1 1 M 1 1 1 1 1	L	Copyright Pars	sons Brinckerhoff		



ogin: desouza



-ogin: desouz





Hirwaun Power Limited | Figure 11.5 | Visual Impact | Size A3 | View west from A465

SHEPPARD ROBSON





Hirwaun Power Limited | Figure 11.6 | Visual Impact | Size A3 | View from Rhigos County Primary School







Hirwaun Power Limited | Figure 11.7 | Visual Impact | Size A3 | View from A4061 looking down into valley from the South








Hirwaun Power Limited | Figure 11.8 | Visual Impact | Size A3 | View from residential property along A4059 at grave yard



SHEPPARD ROBSON











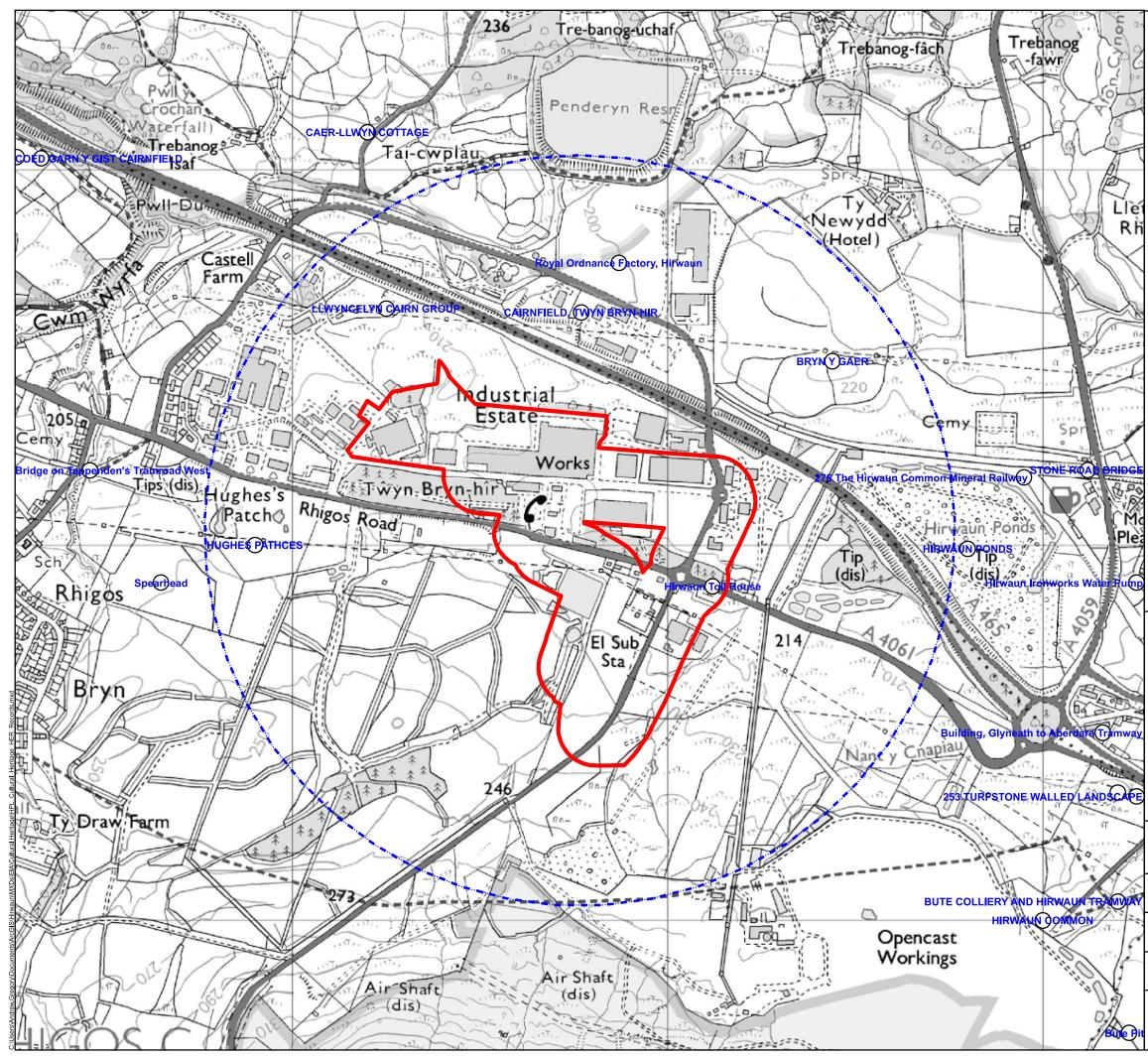
Hirwaun Power Limited | Figure 11.10 | Visual Impact | Size A3 | View 4 from Industrial Estate Main Avenue











# Legend

 $\bigcirc$ 

**Project Site** 

1km Study Area

Historic Environment Records

Reproduced from Ordnance Survey digital map data. © Crown Copyright 2012 All rights reserved. Licence number 01000031673.



# **Cultural Heritage HER Records**

DOCUMENT REF:	SITE DESIGN VERSION:	DATE:
РВ	v1	08/10/2013
BAR SCALE	0 0.1 0.2	0.3 0.4
<b>1:10,000</b> @ A3		Km
DRAWN BY:	CHECKED BY:	APPROVED BY:
AG	CL	CL
PARSONS BRINCKER		gure 14.1